






Bushwalking in Flinders Ranges National Park

Ancient and dramatic mountain landscapes, peaceful tree-lined gorges, a seasonal wealth of wildlife and the sense of space unique to the semi-arid zone combine to make the Flinders Ranges National Park one of South Australia's best bushwalking destinations.

Flinders Ranges National Park is located 450 kilometres north of Adelaide in the central Flinders Ranges. The park comprises approximately 100 000 hectares and includes the Heysen Range, Brachina and Bunyeroo gorges and the breathtaking Wilpena Pound. There are a variety of walking trails that allow visitors to explore the park's major attractions, highlighting the contrasting diversity of plant and animal communities unique to this region.

The mild temperatures from April to October make this period the most comfortable for walking. During the summer months, temperatures range from 30°C - 45°C making walking more difficult. No matter what time of year you are visiting, a careful responsible approach to bushwalking is essential for your safety.



Yacca

Walks and Hikes

There are three walks and fourteen hikes within the park. Walks are accessible to people of all ages and fitness levels including children. They are well-defined, even surfaced trails. Hikes require some experience and a reasonable fitness level, as some sections can be quite steep and uneven.

Where to start?

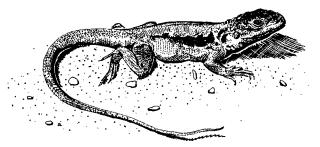
- Select a walk or hike from this brochure to suit your ability.
- 2. Be prepared and carry relevant maps, a compass, whistle, matches and plenty of water (at least 3 litres of water per person for walks of more than two hours)
- 3. Enter your details into the Bushwalkers Register at the Wilpena bushwalking trailhead if you are planning a walk of three or more hours.
- 4. Inform a responsible person of your planned route and expected time of return. Searches will only be initiated if staff are informed that walkers are overdue.
- 5. Study the trailhead sign and familiarise yourself with the checkpoints and landmarks.
- 6. Follow the markers, keep to the trail and enjoy!

The maps in this brochure are a guide only. Please collect further maps, brochures and information on some of the walking trails described in this brochure from the Wilpena Visitor Centre.

Cycling in the park

Flinders Ranges National Park has fantastic mountain bike opportunities for visitors. Several roads and the Mawson Trail provide access to some of the most stunning scenery in the park.

The Mawson Trail is accessible from Wilpena, Yanyanna, Trezona and Dedman's Hut. Information on water availability en route is available at the Wilpena Visitor Centre. Please carry appropriate equipment including a puncture repair and first aid kit.



Fire restrictions

- Wood fires are not permitted during the fire danger season from 1 November to 15 April.
 Gas and fuel stoves are permitted except on days of Total Fire Ban when no fires are permitted.
- Wood fires are not permitted inside Wilpena Pound. Gas fires are only permitted at Cooinda camp except on days of total fire ban.
- Outside of fire ban season, wood fires are only permitted at designated areas in campgrounds.
- Please remember that fallen timber plays a valuable role in the natural environment and collection of firewood within the park is not permitted - penalties apply.

The Heysen Trail

The Heysen Trail is a long distance walking trail, which traverses the state's principal mountain ranges between Cape Jervis, on the tip of the Fleurieu Peninsula in the south, to Parachilna Gorge in the Flinders Ranges in the north. This trail passes through some of the most spectacular areas within Flinders Ranges National Park.

Many of the walking trails within the park utilise parts of this long distance trail. Walkers may, however, choose to undertake whole sections of the Heysen Trail. It is important that walkers purchase the relevant 1:50 000 topographic maps before commencing the following hikes:



Wilpena to Yanyanna Hike (Hard) 6 hours one way – 20.5 km one way



Yanyanna to Trezona Hike (Moderate) 3 hours one way – 9.5 km one way



Trezona to Aroona Hike (Moderate) 4 hours one way – 13 km one way

Within the Flinders Ranges National Park, the Heysen Trail is closed between 1 November and 31 March each year and on days of Total Fire Ban.



Hills Homestead Walk

Follow Wilpena Creek and encounter relics and reminders of pioneering life inside Wilpena Pound. Signs titled 'If the walls could talk', tell the story of Jessie Hill, daughter of the first pioneer family to live in the homestead. A shuttle bus is available to shorten the walk.

Access: This walk begins from the bushwalking trailhead at the Wilpena Visitor Centre complex.

Sacred Canyon Walk

A short walk along a gum-lined creek leads to the site where ancient Aboriginal rock engravings are found in smooth sandstone walls. The images representing animal tracks, people and waterholes, have been pecked into the sheer rock faces with stone tools. Some images are very weathered and are best seen in the soft light of morning or afternoon. Out of respect for the Adnyamathanha culture please do not touch the engravings.

Access: This walk begins from the Sacred Canyon car park, located 19 kilometres south-east of Wilpena off the Wilpena - Blinman road.

Wilpena Solar Power Station Walk

Discover the largest Solar Power Station in Australia, which supplies Wilpena with energy. A short walk to the lookout will give you a view of the set-up.

Access: This walk begins from the Solar Station car park, one kilometre from Wilpena on the main road.

Wangarra Lookout Hike

Follow Wilpena Creek through towering River Red Gums, native pines, scented acacias and a seasonal array of wildflowers for spectacular panoramic views of Wilpena Pound. 'Ikara' the Adnyamathanha (Aboriginal) name for Wilpena Pound is a natural rock formation resulting from millions of years of erosion. A shuttle bus is available to shorten the walk. The lower lookout is 300m on from Hills Homestead. Continue on another 300m to the upper lookout.

Access: This hike begins from the bushwalking trailhead at the Wilpena Visitor Centre complex.

Trezona Hike

Discover some of the earliest life forms on earth in the Trezona formation. This area was heavily grazed when the park was a pastoral property.

Access: This hike begins from Trezona Campground, 40 kilometres north of Wilpena along the Brachina Gorge Road.

Yuluna Hike

From the historic Aroona homestead and the restored pug and pine hut, experience the landscape that inspired painter Hans Heysen on his visits to the Flinders Ranges. The trail weaves through an impressive enclave in the ABC Range.

Access: This hike begins from the Aroona car park, 50 kilometres north of Wilpena.

Drought Busters Hike

Discover how plants survive water shortages in arid conditions. This short hike features a seasonal array of wildflowers.

Access: This hike begins from the bushwalking trailhead at the Wilpena Visitor Centre complex.

Arkaroo Rock Hike

Admire Adnyamathanha rock paintings featuring ochre and charcoal images that tell the creation story of Wilpena Pound. Look for evidence of fire regeneration of native plants. Enjoy spectacular views of the Chace Range at sunset. The rock paintings are best seen in morning light.

Access: This hike begins from the Arkaroo Rock car park, 17 kilometres south of Wilpena on the Hawker Road.

Red Hill Lookout Hike

Enjoy spectacular views of the Aroona Valley and Heysen Range with Wilpena Pound in the distance.

Access: This hike begins from the Aroona car park, 50 kilometres north of Wilpena and quite steep in sections.

Aroona to Youngoona Hike

Follow in the footsteps of early shepherds and discover the ruins of old pastoral runs. Pass through contrasting rock formations and plant communities while enjoying views of the ABC, Heysen and Trezona ranges.

Access: This hike begins from the Aroona car park, 50 kilometres north of Wilpena.

Wilkawillina Gorge Hike

Habitat of the Yellow-footed Rock-wallaby, this gorge features unique geological features and permanent water in contrast to its drier surrounds.

Access: This hike begins at the Wilkawillina car park, 45 kilometres north-east of Wilpena off the Oraparinna - Wirrealpa road.

Mount Ohlssen Bagge Hike

Steep rocky inclines followed by rewarding views of Wilpena Pound and the surrounding area. This hike incorporates excellent reptile habitat.

Access: This hike begins from the bushwalking trailhead at the Wilpena Visitor Centre complex.

Bunyeroo Gorge Hike

This trail follows Bunyeroo Gorge, one of the most peaceful and scenic gorges in the park. The gorge provides great opportunities for observing wildlife and interesting rock formations. Bullock teams and coaches transporting copper, mail and produce used the gorge in the 19th century to access the western plains.

Access: This hike begins from the Bunyeroo car park, 18 kilometres north of Wilpena along the Bunyeroo Gorge Road.

Bunyeroo and Wilcolo Creek Hike

Follow this well-marked trail through native pine groves along the hilltops of the ABC Range.
Enjoy views of Wilpena Pound.

Access: This hike begins from the Bunyeroo car park, 18 kilometres north of Wilpena along the Bunyeroo Gorge Road.

Bridle Gap Hike

The trail, which forms part of the famous Heysen Trail, bisects the floor of Wilpena Pound. A variety of mallee, native pine and heath habitats provide excellent opportunities for keen naturalists to observe interesting local birds including wrens, robins, parrots and raptors.

Access: This hike begins from the bushwalking trailhead at the Wilpena Visitor Centre complex.

St Mary Peak Hike

Enjoy a challenging, long hike to the highest peak in the Flinders Ranges where you will be rewarded with 360° views of the ranges, salt lakes and surrounding plains. St Mary Peak is central to the Adnyamathanha creation story. For this reason the Adnyamathanha people of the Flinders Ranges would prefer that visitors do not climb to the summit of the peak. The shorter option to Tanderra Saddle also affords spectacular views.

Cooinda camp is an overnight camp site within Wilpena Pound. No water or toilet facilities are available.

Access: This hike begins from the bushwalking trailhead at the Wilpena Visitor Centre complex.

Malloga Falls Hike

A long, flat trail that traverses the floor of Wilpena Pound to the spectacular rock faces of Edeowie Gorge and the stunning Malloga Falls. The trail is not marked beyond Cooinda Camp. Beyond this point, bushwalkers need to be experienced and possess navigational skills. Prior to commencing this hike, bushwalkers must discuss their route with the Wilpena Visitor Centre staff and fill in a Let Us Know Before You Go trip intention form.

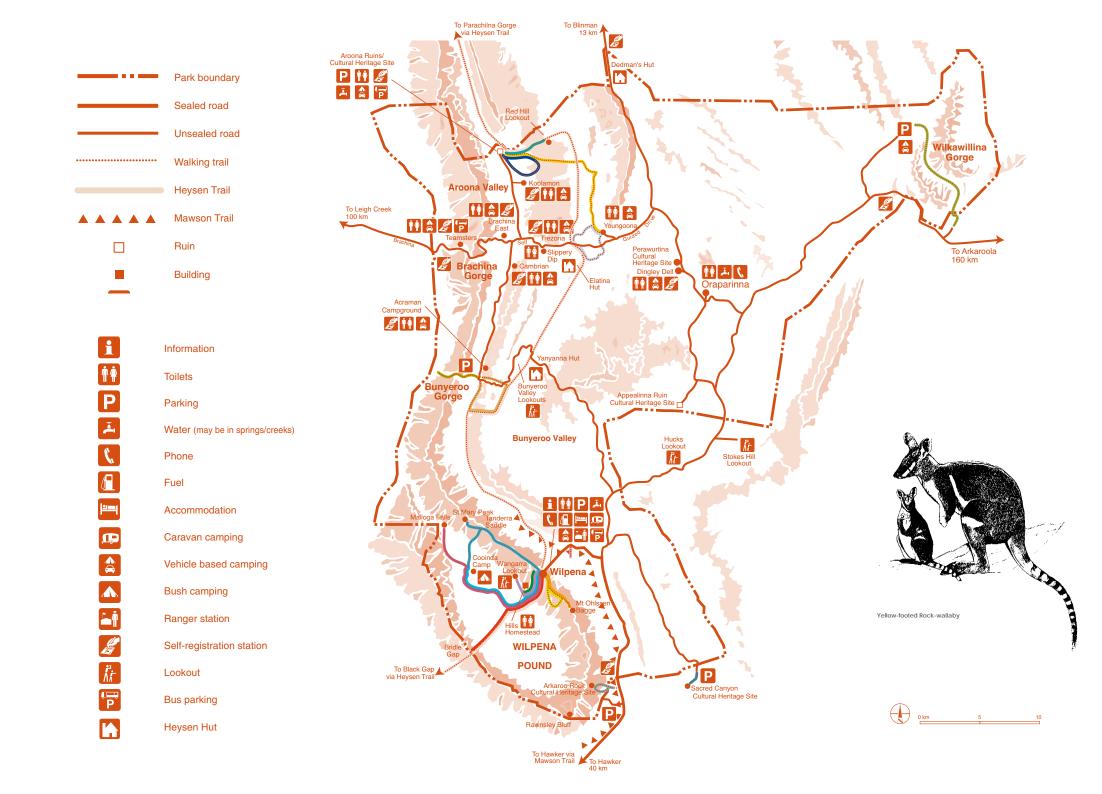
Access: This trail begins from the bushwalking trailhead at the Wilpena Visitor Centre complex.

Select your trail				
select your trail	Trail	Time*	Distance	Trail Notes
• even surfaced trail • suitable for small children	Hills Homestead Walk	2 hours return	6.6 km return	Pioneering heritage inside Wilpena Pound
	Sacred Canyon Walk	1 hour return	500 m return	Adnyamathanha (Aboriginal) rock carvings
	Wilpena Solar Power Station Walk	30 minutes return	500 m return	Short walk to discover the Solar Power Station at Wilpena
HIKE MODERATE • some moderate inclines • irregular surface with loose, uneven base • average level of fitness	Wangarra Lookout Hike (includes Hills Homestead Walk) Lower lookout hike Upper lookout hike	3 hours return 3 hours return	7.2 km return 7.8 km return	Follows creek, spectacular views inside Wilpena Pound
	Yuluna Hike	4 hours return	8 km return	Landscape that inspired Hans Heysen. Loop trail
	Trezona Hike	4 hours return	8 km return	Views of Heysen Range, open grassland country. Loop trail
	Drought Busters Hike	1.5 hours return	2 km return	Adaptations of plants, seasonal array of wildflowers. Loop trail
	Arkaroo Rock Hike	2 hours return	3 km return	Adnyamathanha (Aboriginal) rock paintings. Loop trail
	Bunyeroo Gorge Hike	3.5 hours return	7.5 km return	Peaceful gum-lined gorge, interesting rock formations
	Bunyeroo and Wilcolo Creek Hike	5 hours return	9.2 km return	Native pine groves along hilltops, cool, gum-lined creeks
	Bridle Gap Hike	6 hours return	18.8 km return	Observe wildlife through the floor of Wilpena Pound

^{*} Time is generously estimated from an average walking speed varying from 1 to 3 km per hour. Allow extra time for resting and sightseeing.

Select your trail	Trail	Time*	Distance	Trail Notes
HIKE HARD • some steep inclines • irregular surface with loose, uneven base • average level of fitness • some hiking experience	Red Hill Lookout Hike	4 hours return	9 km return	Aroona Valley and beyond views
	Aroona to Youngoona Hike	7 hours one-way	15.4 km one-way	Pastoral heritage, excellent views, contrasting rock formations
	Wilkawillina Gorge Hike	6 hours one-way	11.4 km one-way	Habitat of Yellow-footed Rock- wallaby, unique geological features
	Mount Ohlssen Bagge Hike	4 hours return	6.4 km return	Excellent views of Wilpena Pound, diverse reptile life
	St Mary Peak Hike - direct route (outside trail) loop route (inside trail)	6 hours return 9 hours return	14.6 km return 21.5 km return	Breathtaking views of central Flinders Ranges
	Malloga Falls Hike	9 hours return	23.2 km return	Spectacular Edeowie Gorge

^{*} Time is generously estimated from an average walking speed varying from 1 to 3 km per hour. Allow extra time for resting and sightseeing.



The National Parks Code

Help protect your national parks by following these guidelines:

- Leave your pets at home
- Take your rubbish with you
- Observe fire restrictions usually 1 November to 30 April. Check CFS hotline 1300 362 361.
- Conserve native habitat by using liquid fuel or gas stoves
- Camp only in designated areas
- Respect geological or heritage sites
- Keep our wildlife wild. Do not feed or disturb animals, or remove native plants
- Keep to defined vehicle tracks and walking trails
- The use of generators and chainsaws are not permitted
- Be considerate of other park users.

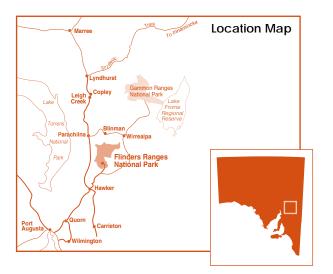
Thank you for leaving the bush in its natural state for the enjoyment of others.

Walk Safely



Be prepared when bushwalking:

- Wear sturdy shoes, hat and sunscreen
- Carry sufficient drinking water
- Keep to the defined walking trail and follow the markers
- Inform a responsible person of your proposed route and expected time of return
- Weather conditions can change quickly, ensure you have appropriate wet weather clothing.



Local emergency numbers

Police (08) 8648 4028 Ambulance 000 Fire/CFS - Wilpena (08) 8648 0049 or Hawker (08) 8648 4065

For further information contact:

Flinders Ranges National Park

Wilpena Visitor Centre

PMB 22 Wilpena via Hawker SA 5434

Phone: (08) 8648 0048 Fax: (08) 8648 0092

www.environment.sa.gov.au/parks/

Phone Information Line (08) 8204 1910 Email: dehinformation@saugov.sa.gov.au Website: www.parks.sa.gov.au

© Department for Environment and Heritage Printed March 2007 FIS 2732.07

ISBN: 1 9212389 76 1